# Introducing PoliRuralPlus Web 2.0: A new era in project management and collaboration

## Explore the future of project management with PoliRuralPlus Web 2.0: Enhanced technology for seamless collaboration and data sharing

We are pleased to announce the launch of the new version of PoliRuralPlus Web, designated as PoliRuralPlus Web 2.0. This platform represents a significant advancement in the integration of technology for project management, data dissemination, and collaborative functionalities.

#### Overview of PoliRuralPlus Web 2.0:

PoliRuralPlus Web 2.0 is designed to enhance the operational capabilities of our stakeholders by offering a unified solution that extends beyond mere communication and dissemination of project results. It acts as a comprehensive hub that incorporates the following key features:

- 1. <u>Project news</u> information from project actions and interesting events
- 2. <u>Data Sharing Social Space</u>: Facilitates an interactive environment where users can share, discuss, and collaborate on data-driven insights and findings.
- 3. <u>Knowledge Management</u>: Streamlines the process of capturing, distributing, and effectively using knowledge within the project scope.
- 4. <u>Geospatial Data Management</u>: Provides tools and interfaces for managing and analyzing geospatial data, essential for projects requiring location-based insights.
- 5. <u>Project Progress Monitoring</u>: Enables real-time tracking of project milestones, deliverables, and overall progress, ensuring that all participants are aligned and informed.

The underlying technology of PoliRuralPlus Web 2.0, termed <u>Hub4Everybody</u>, exemplifies a new and effective way to combine traditional project web functionalities with the dynamic capabilities of a hub and social spaces. This integration ensures a seamless, interactive, and user-centric experience for all project participants.

For more detailed information about PoliruralPlus Web 2.0 and to explore its features, please visit our website: <u>PoliRuralPlus</u>.

Home / News   In Circle S   Al Meetings   Hackathons Image (Internet Topics)   Rural pilots Image (Internet Topics)   Technical pilots Image (Internet Topics)   Open Calls Image (Internet Topics)   Capacity building Image (Internet Topics)   Open Calls Image (Internet Topics)   Capacity building Image (Internet Topics)   Image (Internet Topics) Image (Internet Topics) </th <th></th> <th>ABOUT</th> <th>PILOTS</th> <th>NEWS</th> <th>KNOWLEDGE TRA</th> <th>NSFER</th> <th>MAPS</th> <th>OPEN CALLS</th> <th>RESULTS</th> <th><u>g out?</u> Q</th>		ABOUT	PILOTS	NEWS	KNOWLEDGE TRA	NSFER	MAPS	OPEN CALLS	RESULTS	<u>g out?</u> Q
All   Meetings   Hackathons   Rural pilots   Depen Calls   Capacity building       The Greek Pilot at a Glance:   Fostering Agritech and Agritourism   Incentral Greece   The Greek Pilot focuses on addressing key challenges   and unlocking new opportunities in the agricultural   Separity building				<u>Home</u> /	News					
AllThe Greek Pilot at a Glance: Fostering Agritech and Agritourism in Central GreeceHackathonsExchnical pilotsFor CerlisTechnical pilotsExperimentationThe Greek pilot focuses on addressing key challenges and unlocking new opportunities in the agricultural 				Nev	NS					
	All Meetings Hackathons Rural pilots Technical pilots Open Calls					Fosteri in Cent The Greek and unloc sector in C 13 Jun 2024 The Greek p unlocking m Greece. Its of	ing Ag tral Gre pilot focu king new o Central Gre • Penny Za • Penny Za • Iot focuses ew opportu	ritech and / eece uses on addressin opportunities in t eece. firaki, AUA on addressing the I nities in the agricult	Agritourisi ng key challeng the agricultural key challenges and ural sector of Cen	es d

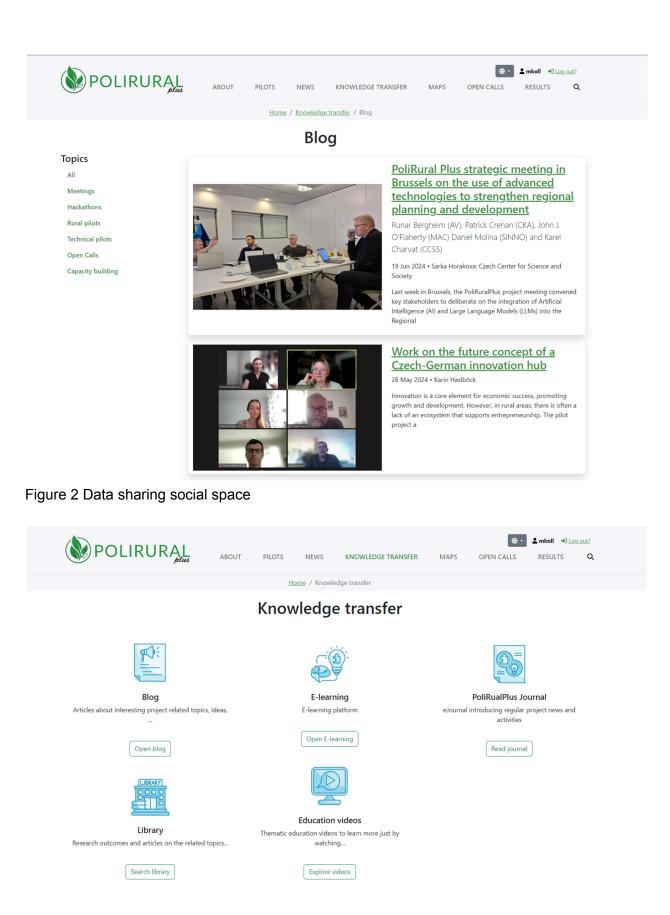


GAIA EPICHEIREIN, fostering a collaborative environment for stakeholders discussion

4 Jun 2024 • Katerina Sachsamanoglou, GAIA EPICHEIREIN

To commence the stakeholder engagement and to support the key activities of the Greek Pilot, GAIA, as one of the partners for the Greek pilot in the PoliRuralPlus project, will enhance the communicat

Figure 1 News



### Figure 3 Knowledge transfer

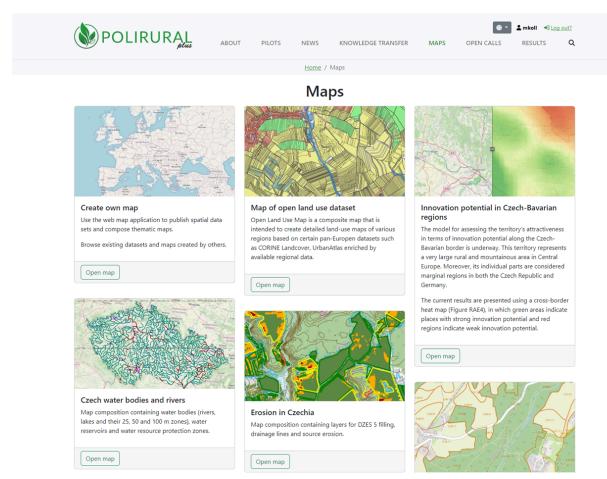
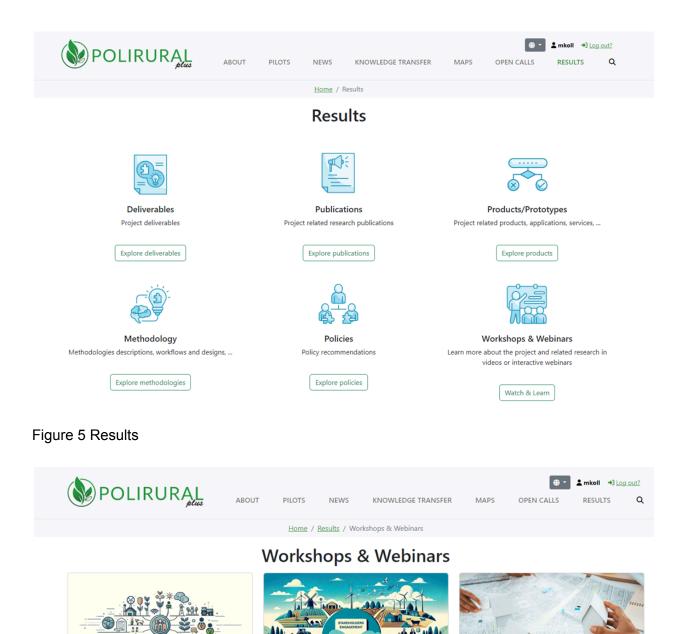


Figure 4 Geospatial Data Management



Webinar Summary of the PoliRuralPlus

The third webinar in the PoliRuralPlus series, focusing

on the Rural Area Planning (RAP) methodology, was

conducted on May 8, 2024. This session provided an

Project on RAP Methodology

overview of the me

Read more

Webinar 2: Summary of the PoliRural

The second webinar of the PoliRuralPlus series,

entitled "Lessons Learned Part 2," was

conducted on April 22, 2024. This session continued

Project

Read more

the exploration of the a

#### Figure 6 Project progress monitoring

Webinar 1: Summary of the PoliRuralPlus

Webinar 1 of the PoliRuralPlus series, titled

disseminate experiences and knowle

"Lessons Learned Part 1", was held

virtually on March 27, 2024. The session aimed to

Project

Read more

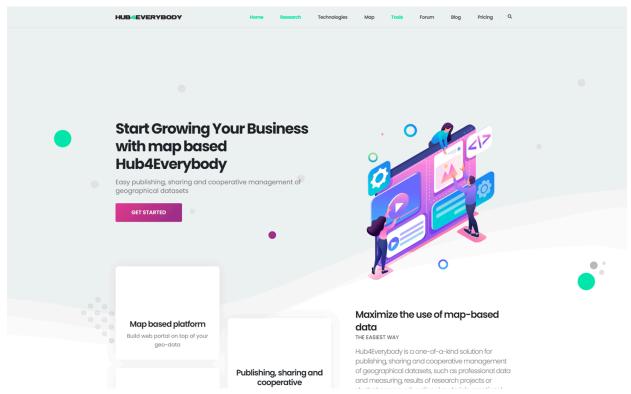


Figure 7 Hub4Everybody